## Featured Attractions...

#### 6 Presque Isle State Harbor



Presque Isle offers the only natural harbor on Lake Huron with a new marina offering water, restrooms, showers, diesel, electricity, pumpout, gasoline, launch, fishing pier, dog run, grills, and the Portage Restaurant. The Old Presque Isle Lighthouse is a short walk up the path. The Presque Isle Harbor Wooden Boat Show is held

midnrreservations.com

on the 3rd Saturday in June each year! presqueisleharborwoodenboatshow.com

# Presque Isle Lighthouses 🛅 🚮 🖤 🗶 开



The Old Presque Isle Lighthouse was built in 1840; hand-hewn stone steps lead to the top of the tower for a panoramic view of the Lake Huron shoreline and the harbor. The New Presque Isle Lighthouse, with a tower height of 109 feet, is the tallest lighthouse on the Great Lakes with a hundred-acre park, picnic area, and museum. The light

Old Presaue Isle Light Isle Light

#### 8 Thompson's Harbor State Park



was first lit in 1871 and is still operational.

presqueislelighthouses.org

A designated Dark Sky Preserve Situated along 7.5 miles of Lake Huron shoreline, this undeveloped park provides a rustic retreat for hikers exploring the park's six miles of trails. Hike in late May and June to see beautiful spring wildflower blooms. The rare dwarf lake iris may be seen in late May along the trails and on the

shoreline just west of Observatory Point. Thompson's Harbor now has 2 rustic cabins, michigan.gov/thompsonsharbor

#### Harbor View/Quarry View



At Quarry View, stand at the observation deck and overlook the world's largest open pit limestone quarry or watch the ships being loaded at nearby Harbor View, one of the few places in Michigan where observers can get such a close-up view.

# PH Hoeft State Park



### 2 Sacred Rock



This massive boulder of Engodine dolomite, measuring 20' X 8' X 6', was deposited along the shore when the last glacier receded from the Great Lakes. The Native Americans believed it was sacred and were known to make sacrifices at the rock whenever they passed up or down the lake.



40 Mile Point

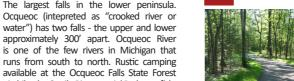
Liahthouse Park

Glawe School was built in 1885 by Christian Glawe. The one-room schoolhouse, located in 40 Mile Point Lighthouse Park, is open Saturday and Sunday from 12:00 pm to 4:00 pm in the summer. If the flag is up, the school is open!

# 

The 1896 lighthouse features a restored bunkhouse gift shop, the Calcite Pilothouse, picnic area, and beach. Open Memorial Day weekend through mid-October. The entrance to the park is located approximately 100 yards north of the Lighthouse Park sign on US 23. Bike from Rogers City to the lighthouse on the Huron Sunrise Trail! 40milepointlighthouse.org

#### Ocqueoc Falls 🛕 🛧 🛣 🛃 🚱 🔓 The largest falls in the lower peninsula.



34

36 Huron Sunrise Trail

Lakes history. 367 N. 3rd Street. gllmm.com

Seagull Point Park

Great Lakes Lore Maritime Museum

The Great Lakes Lore Maritime Museum

specializes in memories, not just artifacts. The

generations of men and women who risked

life itself to sail these waters are enshrined and

remembered here as are their uniforms, personal

possessions, navigational and other maritime

tools. Step into four centuries of fascinating Great

Seagull Point is a favorite place to watch sunsets

The park features an extensive network of nature

trails, a mile of unspoiled beach, low dunes and

woodlands, and a nice view of the shoreline back

▝▋▌▛▕▓▕▃▎▓▖⊲▌

On the banks of the Trout River, this 270-acre

park features picnic areas and family fishing

in addition to 7 miles of hiking, biking, and ski

paths that connect to the Huron Sunrise Trail.

to Rogers City and beyond.

Herman Vogler Conservation Area

1/2 000

2019



Up North Trails

upnorthtrails.org

145-mile birding trail

sunrisecoastbirding.org

Winding through woods with a spur to the Herman Vogler Conservation Area and north along Lake Huron from Rogers City, the Huron Sunrise Trail is one of northern Michigan's most beautiful. The all-asphalt trail ends at 40-Mile Point Light for an 8 mile ride.



Onaway Chamber of Commerce onawaycommunitychamber.com 1-989-733-2874

Michigan DNR michigan.gov/dnr

> ARTrail 200-mile arts & culture trail artownmichigan.org

Funding for this brochure was made possible through: MI Department of Transportation Technical assistance and brochure design provided by: Northeast MI Council of Governments Video funding was provided by Michigan DEQ Coastal Zone Management Program


**BROCHURE COMMODITY CODE 8014-0745** 

5.300 miles of trails in Northern MI

**Sunrise Coast Birding Trail** 









This magnificent, heavily wooded 300-acre lakefront park has a mile of sandy Lake Huron shoreline, 143 camp sites, a mini-cabin, and a day-use area with swimming, playground and picnic facilities. Bike into Rogers City on the Huron Sunrise Trail. michigan.gov/hoeft



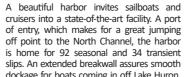
The world's largest limestone guarry, the giant ships of the Bradley fleet, Native Americans, frontier pioneers, lumberjacks and lumber barons, the Bertram Sisters' Millinery Shoppe, and a 1900s school room are just a few of the exhibits that document the rich history of the

p.m. thebradlevhouse.com



Outdoor enthusiasts will enjoy these 30 miles of ATV, hiking, mountain biking, snowmobiling, and cross country ski trails as well as camping, hunting, fishing, and horseback riding in a beautiful forest setting.





dockage for boats coming in off Lake Huron.

The breakwall extension has a fishing platform for anglers wishing to try their luck. Adjacent to the marina is Lakeside Park with its playground and swimming beach. Restaurants and shopping just a few blocks away. rogerscity.com

#### Presque Isle County Historical Museum

county. Free admission. Open Tuesday-Saturday, May - September, from 12-4

